### EL ALBARDINAL BOTANIC GARDEN

The Andalusian Network of Botanic Gardens in Natural Sites is definitively positioned for the development and efficient application of the World Conservation Strategy for the Nature and the Convention on Biological Diversity. As centres for conservation, recovery and reintroduction of wild species, the Network participates in the conservation strategy of this Ministry and coordinates with other regional, national and international bodies and institutions such as the International Association of Botanic Gardens (IABG) and the Iberian-Macaronesian Association of Botanic Gardens (AIMJB).



Botanical Garden Network distribution Biogeographic regions

# EL ALBARDINAL BOTANIC GARDEN

El Albardinal Botanic Garden represents natural flora and agriculture from semi-arid areas of eastern Andalusia. Almost all the different ways in which plants adapt to dryness can be observed here, and it is a great place to discover unique species from the European continent (Iberian/North African endemism) that teach us about the common geological and biological past of south-eastern Andalusia and Africa.



## **Recommendations For Visitors** –

Keep the installations clean. Use the bins provided.
Respect the garden's plants.

• Follow the sign posted routes.

 Photographing, drawing or simply observing are the best ways to enjoy your visit.

• If you walk in silence, you will be able to hear many different sounds.

• For any queries, please ask a member of staff.

## INFORMATION AND RESERVATIONS

e-mail: reservatuvisita.amaya@juntadeandalucia.es

## **USEFUL ADDRESSES**

Regional Ministry of Almería Calle Canónigo Molina Alonso, 8 04071 Almería Tfno. 950 101 676 / Fax. 950 037 107

Cabo de Gata-Níjar Natural Park C/ Fundición, s/n 04071 Rodalquilar-Níjar (Almería) Tfno. 950 100 394 / Fax 950 803 049

El Albardinal Botanic Garden e-mail: jbotanico.albardinal.cagpds@juntadeandalucia.es

## SYMBOLS USED

The plants are identified with plaques containing the following information: Common name in Castilian Spanish and scientific name (in Latin, followed by the name of the authors that wrote the description), botanic family, geographical distribution and level of threat, which is shown using the following icons:

In danger of extinction
Vulnerable
Of special interest





Ganadería, Sostenible

Consejería de Agricultura, <sup>(</sup> Pesca y Desarrollo **RED ANDALUZA JARDINES BOTÁNICOS** ÉN ESPACIOS NATURALES Europa invierte en las zonas rurales

### EL ALBARDINAL BOTANIC GARDEN

Andalusia's prime location between the Atlantic Ocean and the Mediterranean Sea, as well as between two different continents gives way to a huge range of ecosystems and environments, with extremely varied climates and terrains, where a rich botanical and mycological heritage has developed. Our Community has about 4000 different species of superior plants and about 3500 species of fungi, many of which are endemic to Andalusia and some are threatened due to several factors.



Botanic and mycological gardens contribute to the conservation of this natural heritage. For this reason, a Network of Gardens has been set up, distributed with criteria concerning ecology, awareness, conservation and exhibition of the plats and fungi that make up the Mediterranean Forest of Andalusia; in this way, each member of the Network dedicates their efforts to local flora and vegetation, paying special attention to rare and threatened flora, in coordination with the other gardens. The Mycological Garden forms a regional representation of fungi in Andalusia. EL ALBARDINAL BOTANIC GARDEN

EL ALBARDINAL BOTANIC GARDEN

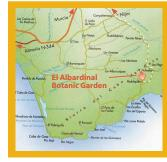
**COLLECTIONS** 

plants, as well as the

disappear.

### Location

It is located in Rodalguilar, an old mining town linked with the extraction of gold. Nowadays, after an intense remodelling process, it has been converted into an environmental management centre for the Cabo de Gata-Níjar Natural Park. Situated 40km from Almería and 20km from Níjar, it can be accessed from Almería by following the N-344 via Retamar, Ruescas and the crossroads at El Pozo de los Frailes, and from Níjar via Fernán Pérez and Las Hortichuelas. From Murcia, via the Mediterranean Motorway, taking the Campohermoso exit, and then passing via Fernán Pérez and Las Hortichuelas.



### The Garden

## **CLIMATE BOUND VEGETATION** (Climatophilous)


The evolution of vegetative communities that greatly depend on the general characteristics of the climate is shown. In our tour, we start by looking at copses formed by European fan palms, kermes oaks and mastics (1), Ziziphus lotus and Periploca laevigata (2) and jujubes (3) which occupy the most favourable locations in the Almerian Sector. As the environmental conditions become worse or further changes occur due to human activity, they are taken over by esparto grass, bushes, tomillar shrubbery and robust grasslands.

## VEGETATION BOUND TO SPECIFIC TERRAINS

This part of the garden is dedicated to vegetative communities that depend on the edaphic and specific microclimatic factors. Dunes and beaches, salt marshes, gypsum areas, sub-deserts in Tabernas, rocky areas and ponds amongst others are present in our tour, and in all of these you will find plants that are perfectly adapted for survival in these tough environments.

## TRADITIONAL CROPS

Grain producing steppes (dry



### **Climatophilous vegetation**

- Groves of European fan palms, kermes oaks and mastic trees
- 2
- 3
- 4

- 8 Area of thyme plants
- 9
- 10
- 37
- 26a Sisal shrubberies

24a

- 20 21 22 23 Arboreal crop
- 31 32 33 Horticultural crops
- Grapevine cultivation 25b
  - Caper cultivation

- - 13 Wet areas and coastal cliffs
  - 14 Baetic matorral shrubberv
  - 15 16 Halophile plants
  - 17 18 Littoral dunes
  - 19 Gypsiferous soil plants

### Endemism and threats

28 29 Endemism and threats

### Collections

- 27 Useful plants 9a Adaptations
- 13a Bulbous, annual and hemicryptophyte plants

### Creek

- 37 Creek
  - Natural area
  - 🔊 Natural area



19 19

Garden area

35b

General

36

1

34 35a Palm grove

Buildings

Rest area

Roads

Succulent plants

Recommended itinerary

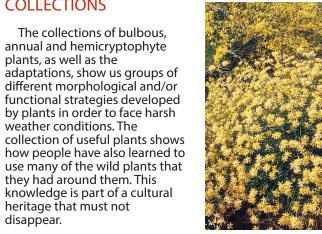
Garden area

Paths and exhibition

Building remains

Ponds and small lakes

Service door



## THREATENED, RARE AND **ENDEMIC VEGETATION**

The huge diversity of substrata and the exceptional and demanding climate conditions together determined the appearance of a strange and "rare" flora within Europe. There are numerous endemic species from this part of the World.

This is an exhibition of species that come from other parts of the world, adapted to live in extremely dry conditions.



This shows both foreign species that are well adapted to the local climate and that have traditionally been used in house gardening; as well as other species that are not currently used for these purposes but could be used as a new economic resource.

### Limonium sp.

Periploca laeviaata

1

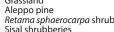
Ziziphus lotus and Periploca laevigata shrubberies Jujubes

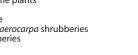
- Esparto grass plants on volcanic soil
- 5 Esparto grass plants on chalky soil 6 Matorral on volcanic soil
- Matorral on chalky soil 7
- Area of thyme plants
- Grassland
- 25a Retama sphaerocarpa shrubberies

### Traditional crops

- 24 25 26 Herbaceous crops
- 26b Weed species









## PALMS, CACTI AND CRASSULACEAE

